

Agenda

```
Introductions – Tommie Jones, DGS (MC for Run of Show)
     Councilman Charles Allen
     DPR Staff
     DGS Staff
     Design-Build Teams
           Keystone Plus
           Moya Design Partners
           LandDesign
          AMT, LLC
     Housekeeping Issues
Welcome from Councilmember Charles Allen (Ward 6)
Presentation – Cassidy Mullen, DGS Project Manager | LandDesign
     Survey Results
     Concept #2
     Brief Q & A
Next Steps
     Next Community Meeting – April 3 – Eastern Market North Hall
     Attendees -- please enter contact data on Sign-in Sheet
```

DISTRICT





Introductions

DESIGN BUILD

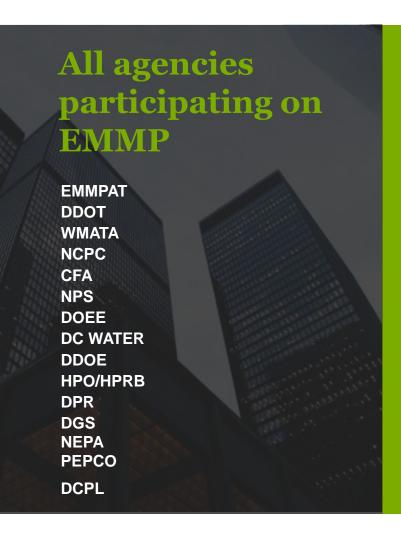








AGENCY Input



Eastern Market Metro Park Advisory Team

Martin Smith (AICP Barracks Row Main Street)

Gerald Sroufe (ANC 6B Commissioner)

Nicky Cymrot (Capitol Hill Community Foundation)

Patty Brosmer (Capitol Hill BID president)

Laura Marks (CM Allen's Office)

Nichole Opkins (CM Allen's Office)

Donna Schedar (EMCAC)

Julie Aronson (Capitol Hill's Chamber of Commerce CHAMPS)

Monte Edwards (Capitol Hill Restoration Society)

Madeleine Odendahl (Eastern Market Main Street)

Brittny Pinto (Ward 6 MOCRS)

Mikaela Ferrill (Ward 6 MOCRS)

Neil Gregory (Friends of the SouthEast Library)

Presentation

01/Process Overview

02/Community Survey Results

03/ Concept Plan Update

04/ Questions

PROCESS Overview

PROCESS Overview

Completed To Date:

| First Advisory Team Meeting

| First Community Meeting

| First Concept Plan Submission

| First Community Survey

| District and Federal Agency Meetings

In Progress:

| Information gathering

| Parking + Traffic Analysis

| Archeological Assessment

| Environmental Assessment

| Ongoing Concept Development



Schedule

O1/

The Design | Build Team will continue to work with District and federal agencies to further the design refinement towards implementable permit drawings.

02/

Concept Development February 2019

1 Columny 2015

Schematic Development Spring 2019

Permit Process
Spring- Summer 2019

Construction Starts Fall 2019

COMMUNITY Input

Online Survey

Survey:

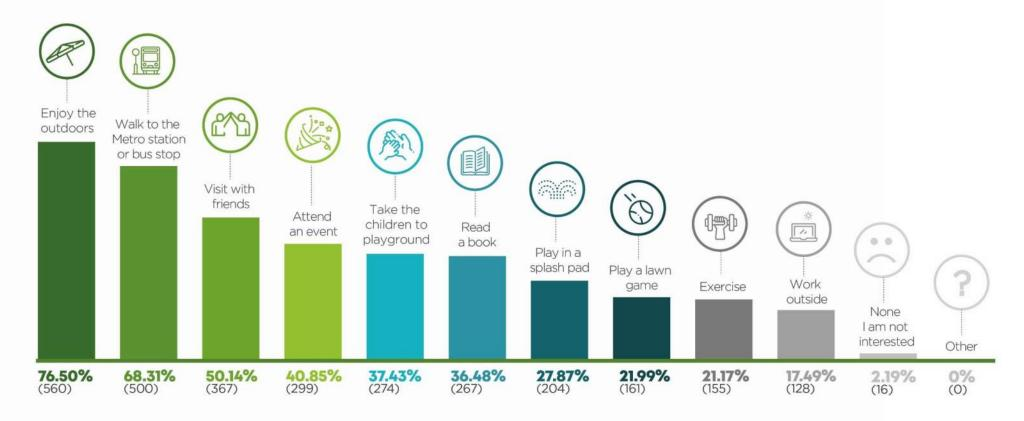
| Available online December 13 - January 21

Respondent Demographics:

- | 732 people responded
- | **73%** are age 28-50
- | 42% have children 0-12 years old
- | 91% live within 1 mile or less of the park
- | 30% work within 1 mile or less of the park

WHICH ACTIVITY WOULD YOU MOST LIKE TO BE ABLE TO DO IN THE NEW EMMP?

Survey allowed selection of multiple answers.



Total respondents: 732

Answered: 732

WHICH ASPECTS DO YOU THINK SHOULD BE PRIORITIZED?

Survey indicates to number the aspects from 1-5, "1" being the most important.

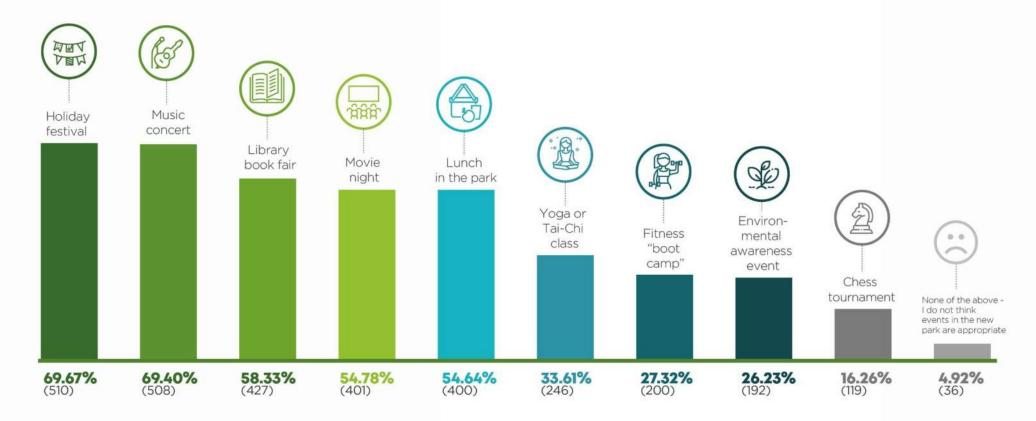
HIGHEST SCORE pedestrian water feature children's environmental safety improvements or public art play space 33.88% 248 25.82% 189 23,50% 172 7.51% 55 9.29% 68 27.32% 200 26,23% 192 21.31% 156 14.21% 104 10.93% 80 19.26% 141 18.72% 137 27.73% 203 19.40% 142 14.89% 109 12.57% 92 33.74% 247 13.80% 101 14.21% 104 25.68% 188 6.97% 51 15.44% 113 13.25% 97 25.14% 184 39.21% 287

Total respondents: 732

Answered: 732

WHICH EVENTS WOULD YOU BE MOST INTERESTED IN ATTENDING IN THE NEW EMMP?

Survey allowed selection of multiple answers.



Total respondents: 732

Answered: 732

PLEASE INDICATE YOUR PREFERENCE FOR PARCEL 6









Keep D St. open





Close D St. and provide drop-off area at 8th St.

CONCEPT Plan

CONCEPT PLAN

Through assessments and agency collaborations, the Design|Build team is developing the master plan towards a fully implementable, permitable design.



Plan Updates

DECEMBER PLAN



UPDATED PLAN



Refined geometries

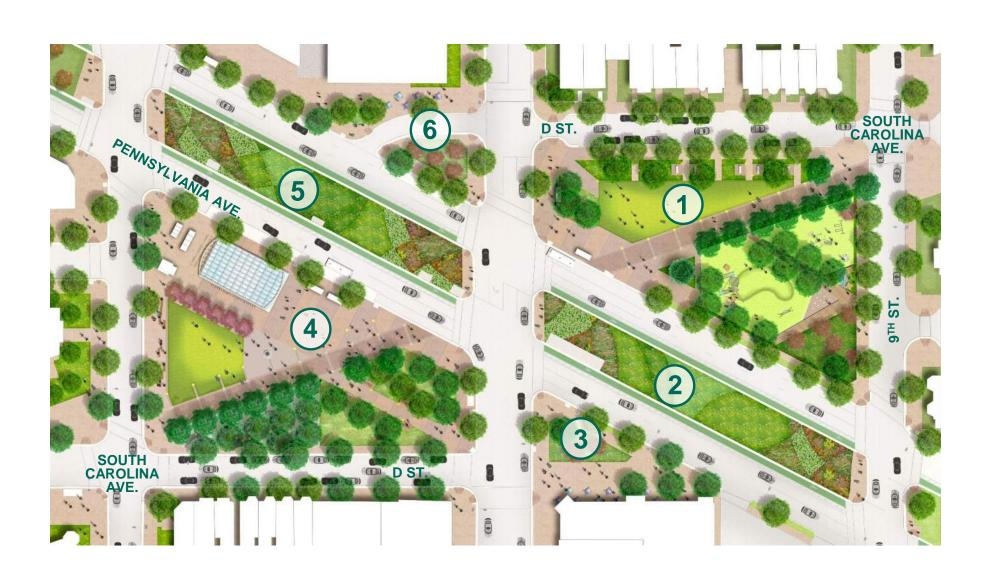
Trees added throughout park

Splash pad added to playground

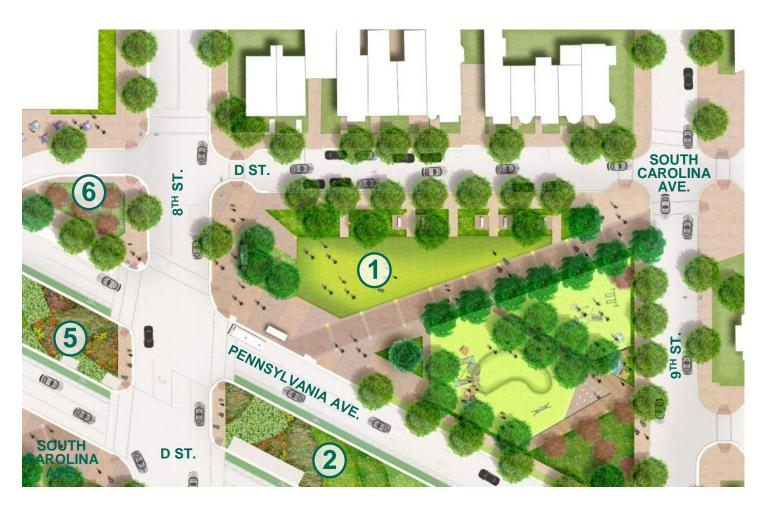
December Plan



Current Plan



PARCEL 1



Community @ Play

- 2-5 + 5-12Playgrounds
- Splash Pad
- Nature play area
- Leisure lawn
- Seating areas
- D St. reversal
- Potential shade structure/pavilion



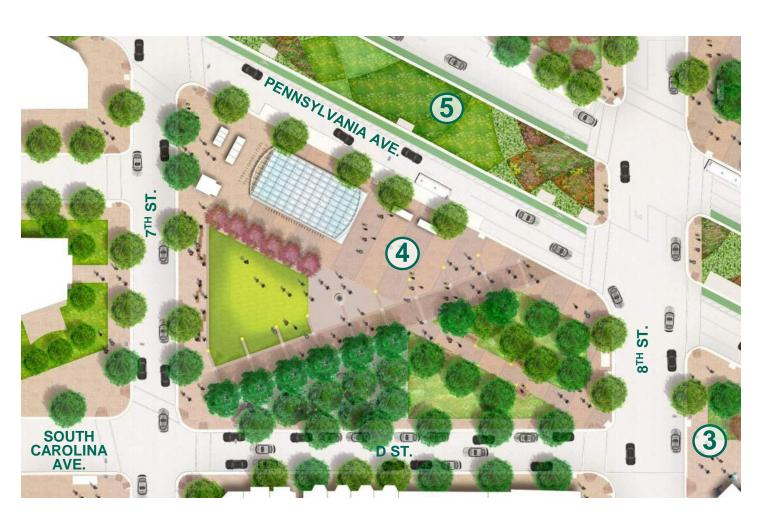
PERSPECTIVE VIEW PARCEL 1, LAWN AREA

Renderings shown for illustrative purpose only, final layout and materials may vary.



PERSPECTIVE VIEW PARCEL 1, PLAYGROUND AREA

Renderings shown for illustrative purpose only, final layout and materials may vary.



Town Square

- Civic lawn faces library (high quality, durable artificial turf)
- Bosque reading room
- Public art opportunity
- 8th Street access
- Consolidated bike facilities
- D St. reversal
- Potential shade structure/pavilion



PERSPECTIVE VIEW PARCEL 4, LOOKING TOWARDS LIBRARY

Renderings shown for illustrative purpose only, final layout and materials may vary.



PERSPECTIVE VIEW PARCEL 4, VIEW LOOKING UP SOUTH CAROLINA AXIS

Renderings shown for illustrative purpose only, final layout and materials may vary.



PERSPECTIVE VIEW PARCEL 4, BOSQUE

Renderings shown for illustrative purpose only, final layout and materials may vary.



PERSPECTIVE VIEW PARCEL 4, BIORETENTION AREA

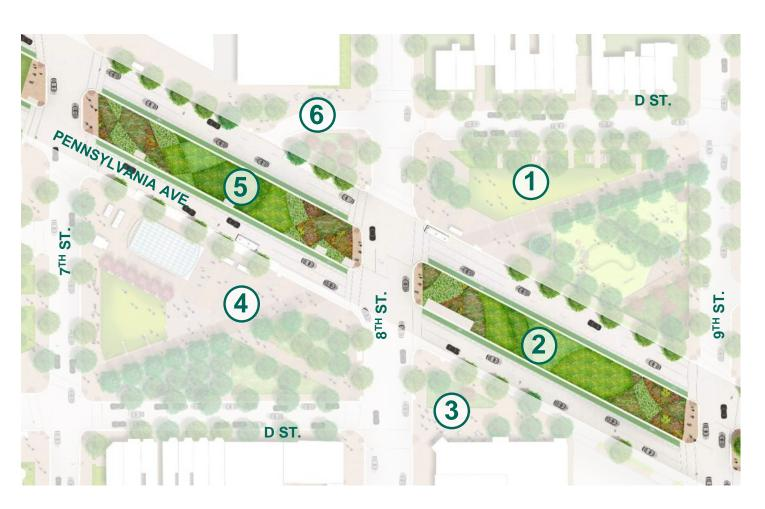
Renderings shown for illustrative purpose only, final layout and materials may vary.



PERSPECTIVE VIEW PARCEL 4, LIBRARY LAWN

Renderings shown for illustrative purpose only, final layout and materials may vary.

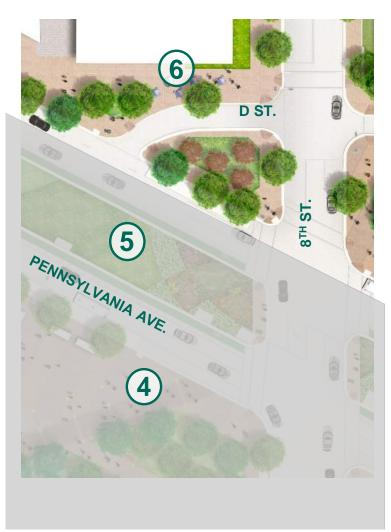
PARCELS 2+5

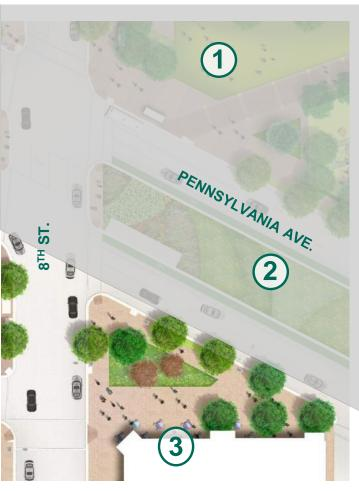


Patterned Landscape

- Will add trees
 where allowed by
 WMATA and DC
 Water
- Landscape pattern for pedestrians and vehicles
- Butterfly Garden
- Visibility across for complete park
- Modest berms or fencing

PARCEL 3+6





D Street Plazas

- Studying at north and south "bowties"
- Maintain visual corridors
- Rain gardens
- Moveable furniture



PERSPECTIVE VIEW OVERALL

Renderings shown for illustrative purpose only, final layout and materials may vary.



Pursuing Envision
Certification through
the Institute for
Sustainable
Infrastructure

Envision is a framework that provides the guidance needed to initiate this systemic change in the planning, design and delivery of sustainable and resilient infrastructure.

Construction Implementation

The Design-Build Team has developed two options for construction of phase one based upon current funding levels.

Budget:

| **\$5.9 million** in current phase for design, permits and construction

Design + Permits:

The master plan is being designed as "permit ready" so that future funding can be utilized immediately for construction.

Construction Strategy Options:

- | Complete one entire parcel, or...
- | Spread the budget to complete different areas across multiple parcels.
- In each scenario the remaining areas will stay as-is until additional funds are available.

Parcel 1 Focus

AREA TO BE CONSTRUCTED

IN THIS CURRENT PHASE



CONSTRUCTED IN FUTURE PHASE WHEN

ADDITIONAL FUNDING BECOMES AVAILABLE

Parcel 1 & 4 Focus

AREA TO BE CONSTRUCTED

IN THIS CURRENT PHASE



CONSTRUCTED IN FUTURE PHASE WHEN

ADDITIONAL FUNDING BECOMES AVAILABLE

Next Steps

```
O1/ Commission of Fine Arts hearing: March 21
```

02/ Final Concept Design Submission: Late March

03/ Next Community Meeting: April 3 – Eastern Market North Hall



THANKS!

EASTERN MARKET METRO PARK

February 6, 2019

For additional information, please visit:

https://dgs.dc.gov/page/eastern-market-metro-park-project

To submit questions and comments, please write to:

emmp@dc.gov

Or contact the DGS Project Managers:

Cassidy Mullen

Lisa Dixon

cassidy.mullen@dc.gov

lisa.dixon@dc.gov

(202) 671-2629

202-645-9271









